



Proposed View Year 1 Distance to Nearest Order Limits 0m

Viewpoint 1 - Winter View northeast from an access track close to to Gate Burton estate

Easting Northing AOD

484286 383483 25

Camera Type Lens Height Above AOD 1.6m 120 ° Angle of View

Canon 5D MkIII Date Time 50mm

11/04/2022 13:48



Viewpoint 1 - Winter View northeast from an access track close to to Gate Burton estate

Easting Northing AOD

484286 383483 25

Camera Type 50mm Lens Height Above AOD 1.6m Angle of View 120 °

Canon 5D MkIII Date

Time

13:48





Proposed View Year 1 Distance to Nearest Order Limits 0m

Viewpoint 1 - Summer View northeast from an access track close to to Gate Burton estate

Easting Northing AOD

484286 383483 25 Camera TypeCanonLens50mmHeight Above AOD1.6mAngle of View120 °

Canon 5D MkIII Date 50mm Time 1.6m 15/09/2022 12:50



Viewpoint 1 - Summer View northeast from an access track close to to Gate Burton estate

Easting Northing AOD

484286 383483 25

Camera Type 50mm Lens Height Above AOD 1.6m Angle of View 120 °

Canon 5D MkIII Date

Time

15/09/2022





Proposed View Year 1 Distance to Nearest Order Limits 0m

Viewpoint 2 - Winter View north-northwest from Clay Lane west of Clay Farm

Easting Northing AOD

484981 383067 11

Camera Type Lens Height Above AOD 1.6m Angle of View 120 °

Canon 5D MkIII Date Time 50mm

13:11

Print Size A1





Viewpoint 2 - Winter View north-northwest from Clay Lane west of Clay Farm

Easting Northing AOD

484981 383067 11


Camera Type 50mm Lens Height Above AOD 1.6m Angle of View 120 °

Canon 5D MkIII Date

Time

13:11

Print Size A1







Proposed View Year 1 Distance to Nearest Order Limits 0m

Viewpoint 2 - Summer View north-northwest from Clay Lane west of Clay Farm

Easting Northing AOD


484981 383067 11

Camera Type Lens Height Above AOD 1.6m 120 ° Angle of View

Canon 5D MkIII Date Time 50mm

13:23

15/09/2022





Viewpoint 2 - Summer View north-northwest from Clay Lane west of Clay Farm

Easting Northing AOD


484981 383067 11

Camera Type 50mm Lens Height Above AOD 1.6m Angle of View 120 °

Canon 5D MkIII Date

Time

15/09/2022 13:23







Proposed View Year 1 Distance to Nearest Order Limits 0m

Viewpoint 3 - Winter View northeast from Clay Lane at the corner of Gate Burton estate

Easting Northing AOD 484136 382725 28

Camera Type Lens Height Above AOD 1.6m 120 ° Angle of View

Canon 5D MkIII Date Time 50mm

11/04/2022 12:07





Viewpoint 3 - Winter View northeast from Clay Lane at the corner of Gate Burton estate

Easting Northing AOD 484136 382725 28

Camera Type 50mm Lens Height Above AOD 1.6m Angle of View 120 °

Canon 5D MkIII Date

Time

12:07





Proposed View Year 1 Distance to Nearest Order Limits 0m

Viewpoint 3 - Summer View northeast from Clay Lane at the corner of Gate Burton estate

Easting Northing AOD

484136 382725 28 Camera TypeCanonLens50mmHeight Above AOD1.6mAngle of View120 °

Canon 5D MkIII Date 50mm Time 1.6m

15/09/2 12:03

15/09/2022





Viewpoint 3 - Summer View northeast from Clay Lane at the corner of Gate Burton estate

Easting Northing AOD

484136 382725 28

Camera Type 50mm Lens Height Above AOD 1.6m Angle of View 120 °

Canon 5D MkIII Date

Time

12:03

15/09/2022





Proposed View Year 1 Distance to Nearest Order Limits 0m

Viewpoint 4 - Winter View north / northeast from Willingham Road, east of the railway bridge

Easting Northing AOD

485252 382596 17


Camera Type Lens Height Above AOD 1.6m 120 ° Angle of View

Canon 5D MkIII Date Time 50mm

11/04/2022 11:19

Print Size A1

Anticipated height of advanced planting in Year 1 (shown at 3m) 







Viewpoint 4 - Winter View north / northeast from Willingham Road, east of the railway bridge

Easting Northing AOD

485252 382596 17

Camera Type 50mm Lens Height Above AOD 1.6m Angle of View 120 °

Canon 5D MkIII Date

Time

11/04/2022 11:19





Proposed View Year 1 Distance to Nearest Order Limits 0m

Viewpoint 4 - Summer View north / northeast from Willingham Road, east of the railway bridge

Easting Northing AOD

485252 382596 17 Camera TypeCanonLens50mmHeight Above AOD1.6mAngle of View120 °

Canon 5D MkIII Date 50mm Time 1.6m 15/09/2022 09:22



Viewpoint 4 - Winter View north / northeast from Willingham Road, east of the railway bridge

Easting Northing AOD

485252 382596 17

Camera Type 50mm Lens Height Above AOD 1.6m Angle of View 120 °

Canon 5D MkIII Date

Time

15/09/2022 09:22





Proposed View Year 1 Distance to Nearest Order Limits 0m

Viewpoint 5 - Winter View north from the A1500 (Stow Park Road)

Easting Northing AOD

484627 381822 19

Camera Type Lens Height Above AOD 1.6m Angle of View 120 °

Canon 5D MkIII Date Time 50mm

11:46

Print Size A1





Existing View Year 15 Distance to Nearest Order Limits 0m

Viewpoint 5 - Winter View north from the A1500 (Stow Park Road)

Easting Northing AOD

484627 381822 19

Camera Type 50mm Lens Height Above AOD 1.6m Angle of View 120 °

Canon 5D MkIII Date Time

11/04/2022 11:46